The Regular Meeting of the St. John's Municipal Council was held in the Council Chamber, City Hall at 4:30 p.m. today.

There were present also Deputy Mayor Ellsworth, Councillors Hann, Hickman, Lane, Puddister, Breen, Tilley, Davis, and Collins.

Regrets: Mayor O'Keefe and Councillor Galgay.

The Deputy City Manager of Planning, Development and Engineering; the Acting Deputy City Manager of Public Works; Acting Deputy City Manager of Financial Management; City Solicitor; Chief Municipal Planner; City Clerk, and Senior Legislative Assistant were also in attendance.

Call to Order and Adoption of the Agenda

SJMC2015-06-08/264R

It was decided on motion of Councillor Collins; seconded by Councillor Hann: That the agenda be adopted as presented.

Adoption of Minutes

SJMC2015-06-08/265 R It was decided on motion of Councillor Hickman; seconded by Councillor Davis: That the minutes of June 1, 2015 be adopted as presented.

Business Arising

Notice of Motion re: St. John's Property Tax Exemption The St. John's Farmers' Market Cooperative Ltd. By-Law

During the last meeting, Councillor Hann gave the following Notice of Motion:

Take Notice that I will at the next regular meeting of the St. John's Municipal Council move a motion to enact the St. John's Property Tax Exemption – The St. John's Farmers' Market Co-operative Ltd. By-Law which will have the effect of exempting this Organization from the real property tax.

SJMC2015-06-08/266R

It was moved by Councillor Hann; seconded by Councillor Lane: That the St. John's Property Tax Exemption - The St. John's Farmers' Market Co-operative Ltd. By-law be approved as presented.

Council concurred that the Farmers' Market was a phenomenal organization that had finally come to fruition and found its proper home. They further noted local businesses, local services and local products need to be supported.

The Cooperative has pledged to raise \$100,000 to make this project happen and City Staff will be securing major funding from all three levels of government to cover the remaining renovation costs. The market will be managed in conjunction with City staff.

The motion being put was unanimously carried.

Quidi Vidi Village

Council considered a memorandum dated June 4, 2015 from the Director of Planning & Development regarding Quidi Vidi Village – Temporary Moratorium on Development Applications, Council Directive R2013-08-05/18.

SJMC2015-06-08/267R

It was moved by Councillor Hann; seconded by Councillor Breen: That the temporary moratorium on development applications in Quidi Vidi Village be formally lifted.

Councillors spoke in favour of lifting the moratorium and commended staff for their efforts in this regard. They noted that any new development would have to keep in character with the Quidi Vidi area. The plan is still a work in progress that clearly identifies the rules and regulations.

The motion being put was carried unanimously.

Notices Published

• A Discretionary Use Application has been submitted requesting permission to occupy 351 Airport Heights Drive as a home occupation for a catering business, "Meals to Go".

SJMC2015-06-05/268R

It was decided on motion of Councillor Davis; seconded by Councillor Puddister: That the above noted application be approved subject to all applicable City requirements.

Police and Traffic Committee Report of May 20, 2015

Council considered the above noted report. Councillor Puddister advised there were 11 items prepared in the report and that item # 10 required the following correction:

• #10 - Request for Traffic Calming, Blackhead Road – should state 30kms instead of 50 kms. This change should also be reflected in the May 27, 2015 minutes.

Link to Police and Traffic Committee Report

SJMC2015-06-08/269R

It was moved by Councillor Puddister; seconded by Councillor Tilley: That the recommendations of the Police and Traffic Committee Report of May 20, 2015 be adopted as presented with the above noted correction.

Councillor Tilley advised that on four occasions he requested consideration of Items # 2 and # 3 of the report:

• 2. Update on Turning Signals, Blackmarsh Road @ Crosstown Arterial

• 3. Update on Turning Signals, Mundy Pond Road @ Crosstown Arterial

He felt that he could not get these issues addressed. Councillor Puddister advised the recommendations for these items were given to maintain stability as the entire area had to be considered.

Councillor Collins spoke to Item # 10 of the report:

• 10. <u>Request for Traffic Calming. Blackhead Road</u>

He requested a curve removal cost estimate for Blackhead Road. Councillor Puddister advised that staff were following up on this request and would report back to Councillor Collins.

Councillor Collins also requested Driver Speed Feedback signs be placed on Blackhead Road @ Linegar Avenue/Jordan Place Intersection. Councillor Puddister asked to refer this request to staff for consideration.

The motion being put was unanimously carried.

Development Committee Report – June 2, 2015

Council considered the above noted report:

Link to Development Committee Report

SJMC2015-06-08/270R

It was moved by Councillor Hann; seconded by Councillor Hickman: That the recommendations of the Development Committee Report dated June 2, 2015 be approved.

Deputy Mayor Ellsworth spoke to Item # 3 of the report, 841 Thorburn Road, and noted that the City does not get much support when trying to protect waterway regions from Holyrood to Torbay. He said we need to protect, secure and safeguard our waterways.

The motion was unanimously carried.

Special Events Committee Report – June 3, 2015

Council considered the above noted report:

Link to Special Events Committee Report

SJMC2015-06-08/271R

It was moved by Councillor Davis; seconded by Councillor Collins: That the recommendations of the Special Events Committee Report dated June 3, 2015 be approved.

Councillor Collins advised that Southside Road has been involved in twelve race routes this year and asked that consideration be given to choosing an alternate route. Council advised that this road is used often due to safety and low traffic volumes and to refer this request to the Special Events Committee for review.

The motion was unanimously carried.

Development Permits List

Council considered as information the Development Permits List for the period May 28 – June 3, 2015.

Link to Development Permits List

Building Permits List

Council considered the Building Permits list for the period of May 28 – June 3, 2015.

Link to Building Permits List

SJMC2015-06-08/272R

It was decided on motion of Councillor Tilley; seconded by Councillor Puddister: That the building permits list for the period May 28 – June 3, 2015 be approved as presented.

Requisitions, Payrolls and Accounts

Council considered the requisitions, payrolls and accounts for the week ending June 3, 2015.

Link to Requisitions, Payrolls and Accounts

SJMC2015-06-08/273R

It was decided on motion of Councillor Tilley; seconded by Councillor Puddister: That the Payrolls and Accounts for the week ending June 3, 2015 be approved.

Tenders

Council considered the following tender:

• Tender 20150573 – Street Rehab #2

SJMC2015-06-08/274R

It was decided on motion of Councillor Tilley; seconded by Councillor Puddister: That the tender be awarded to the overall lowest bidder meeting specifications Modern Paving Ltd. in the amount of \$4,183,248.14, as per the Public Tendering Act.

Econcomic Update – June 15, 2015

Councillor Bruce Tilley presented the highlights of the Economic Update 2015, a copy of which is available at the Office of the City Clerk.

Councillor Davis

• Councillor Davis advised he had met with a Roger's Cable representative to discuss a discretionary use application for a cell tower at 39 Airport Heights Drive. He was trying to locate other placement sites for the tower. He further advised that the City can only voice its concerns and ultimately, Roger's, the CRTC and the Federal government make the final decision.

Adjournment

There being no further business, the meeting adjourned at 5:49 pm.

MAYOR

CITY CLERK

REPORT

Police and Traffic Committee Wednesday, May 20, 2015 at 12 noon Conference Room A, 4th Floor, City Hall

In Attendance: Councillor Art Puddister, Chairperson Councillor Bruce Tilley Councillor Bernard Davis (arrived at 12:50 p.m.) Councillor Sandy Hickman Councillor Danny Breen (left at 1:00 p.m.) Don Brennan, Director of Roads and Traffic Dawn Corner, Manager of Traffic Stephen Fagan, Supervisor Traffic & Parking Blair Bradbury, Development Engineer - Traffic Whelan, Metrobus Percy Rideout, Citizen Representative Seamus O'Keefe, Executive Director George Street Association Constable Paul Didham, RNC Chris Pitcher, Supervisor, Parking Services Derm Layman, Head Foreparson, Traffic Maureen Harvey, Senior Legislative Assistant Kathy Driscoll, Legislative Assistant

1. Request for Crosswalk, Basells Road

Staff reviewed a request to place a crosswalk on Bay Bulls Road in the vicinity of the apartment building a vicinity and the statement building a vicinity of the vicinity of the statement building

A traffic study as conducted which included a count of traffic and pedestrian volumes to determine the Transportation Association of Canada's (TAC) guidelines for a safe crosswalk location. The traffic study revealed only 8 pedestrians crossing in the peak hour, which is far less than what is required (15) for the establishment of a safe crosswalk location according to the TAC warrants. It is recommended that a crosswalk not be installed at this location at this time.

Recommendation

The Committee recommends rejection of the request for a crosswalk on Bay Bulls Road at civic #107.

2. Update on Turning Signals, Blackmarsh Road @ Crosstown Arterial

In response to the Council Directive to increase the left hand turning lane time for Blackmarsh Road to head north/east on Columbus Drive, the Committee was provided with a table illustrating the left turn for eastbound motorists on Blackmarsh Road is operating in a satisfactory manner.

Recommendation:

The committee agreed to maintain status quo with respect to the turning signals at Blackmarsh Road @ the Crosstown Arterial.

3. Update on Turning Signals, Mundy Pond Road @ Crosstown Arterial

The Traffic Division has reviewed the possibility of adding a tyr run arrow/phase on Mundy Pond Road for the eastbound left turn.

An assessment was carried out and it was determined to left hand turning signal would have a negative, undesirable impact.

Recommendation

The Committee recommends that the request for a left turn arrow on Mundy Pond Road be denied.

4. <u>NL Terrace @ East White Hills Road</u>

The Manager of Traffic **acc** sed that she had been in discussions with Engineering on the above noted. It was to that any obstacles obstructing sight distance should be removed such as trees, high accuse set. and that parks staff be consulted.

Recommendation:

The Committee recommends that all obstructing trees be removed from the property to improve the sight lines at the intersection of NL Terrace and East White Hills Road and further that the Department of Engineering be instructed to review the possibility of intersection realignment.

5. Request for a Parking Restriction – Allandale Road

The Committee considered an email from a resident of Allandale Road complaining about parking along the upper part of Allandale Road in the vicinity of Pippy Park where people like to walk, ski, snowshoe, walk dogs and pick berries etc. The residents states that vehicles are parked along both sides of the road making it difficult to travel safely along the road, especially for emergency vehicles who would not likely not be able to get through. The resident suggests that the City, in conjunction with Pippy Park should address this problem.

Recommendation:

The Committee recommends that parking restrictions be implemented at the north extremity of Allandale Road but that consideration be given to the construction of a bulb/turnaround as part of the City 3 Capital Works Program. Referred to Finance to be included in Capita Budget.

6. Request for "No Parking Anytime" – Churchill Avenue

The Committee discussed the unavailability of parking at the Technip Centre in Pleasantville which results in an overflow of parking in Churchill Avenue.

Recommendation:

The Committee recommends approval of the installation of a "No Parking" restriction on the north side of Churchill Avenue from Veteran's Road to Alexander Place and further that staff refer the matter of parking to the Development Committee for follow up.

7. <u>Request for Loading Zone – Cookstown Road</u> Consideration was given to an email from Bridges to Hope requesting a "loading zone" space in front of the Bridges to Hope Building located at Civic #37. Recognizing this is a food bank, which clients who are physically challenged attempting to load and off load vehicles, the organization has requested consideration for a loading zone.

The Traffic Division has reviewed the request and notes that approval will result in the loss of one parking space, however with other spaces in the area, the effect should be negligible.

Recommendation:

That approval be given to replace the parking meter space in front of Bridges to Hope on Cookstown Road with a "Loading Zone 8:00 am - 6:00 pm, Monday to Friday" space.

8. <u>Request for "No Parking" Messenger Drive</u>

Consideration was given to a request from Metrobus to have a parking restriction installed in the bulb at the end of Messenger Drive, as vehicles are parking in the bulb creating a problem for busses to maneuver around with construction ongoing.

Recommendation

The Committee recommends that a temporary "No Parking Anytime" in the bulb of Messenger Drive.

9. Impaired Mobility Parking Issue, 22 Signal Hill Road

The Committee was informed that the resident of #20A Signal Hit Koad has an impaired mobility parking permit and meets the requirements for a designated on street parking space, however, she has no street frontage to accommodate a parking space since her residence is located directly behind civic #20 Signal Hill and.

<u>Recommendation</u> The Committee recommends approval of the installation of the impaired mobility parking space on the nerve side of Signal Hill Road, just west of St. Joseph's Lane for the current resident. The space will remain in place for the period of time the resid**Ont** requires it, but will then be removed.

10. Request for Traffic Calming Blackhead Road.

The Traffic Division has screened Blackhead Road for traffic calming as per the City's Traffic Calming Polo and found that the road does not qualify for calming because of the grade on the ord which exceeds the recommended limit of 9%.

Discussion or place on the benefits of reducing the speed limit in the area; however, staff advised that this is not preferred, given the current speed limit throughout the City of 50 km/hr. Other options were put forward, ie. Warning signs for dangerous curve, or suggestion of speed reduction and the RNC's use of speed radars, It was noted that staff should have additional traffic data for the next meeting.

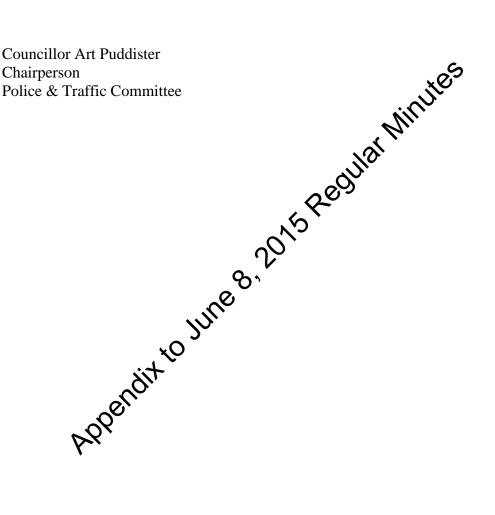
Recommendation Referred to the RNC for additional enforcement.

11. Thorburn Road at Mt. Scio Intersection

Councillor Davis advised that he is still getting complaints from residents of Wigmore about the cross walk on Thorburn Road at Mt. Scio.

Recommendation

That the crosswalk on the south leg at the intersection of Thorburn Road at Mt. Scio be removed.



REPORT/RECOMMENDATIONS TO COUNCIL Development Committee Report June 2, 2015

 Department of Planning, Development and Engineering File No. CRW1500007 Department of Environment & Conservation File reference No. 1031384 Crown Land Grant Referral 131 Back Line - Ward 5 Applicant: Mr. Donald Murphy Agriculture (AG) Zone

It is the recommendation of the Development Committee that Mr. Murphy's request for the Crown Land Grant be approved.

2. Department of Planning, Development & Engineering Nite No. CRW1500006 Proposed Crown Land Lease Proposed Agricultural Use for forage production Department of Environment & Conservation Fit 1023168 Crown Land Lease Referral for 13.16 Hectards Agriculture Access Road - Ward 5 Agriculture (AG) Zone

Council grant approval for the above noted Crown Land Lease. The development of the site is subject to a development application being made submitting a development application. Final approval is subject to the developer satisfying all requirements of the City of St. John's. Any and all development is to maintain a 15 potre buffer from the edge of the high water mark level of Raymond's Brook.

3. Department of Planning, Development and Engineering File No. INT1500022 Proposed Replacement of Train Car with Accessory Building 841 Thorburn Boad Town of Postagal Cove - St. Phillips Broad Cove River Watershed (W) Zone

It is recommended that Council reject the above noted application pursuant to Section 104 of the City of St. John's Act. It is further recommended that Inspection Services issue notice that the aforementioned accessory buildings should be removed from the property.

David Blackmore Deputy City Manager – Planning, Development & Engineering Chair – Development Committee

ST. J@HN'S

Memorandum

Date:	2	015-06-03						
To:	H	lis Worship	the Mayor and Members of Council					
From:		Tanya Haywood, Director, Recreation Division Department of Community Services						
Re:		Special Events Advisory Committee						
The fo	ollowing re ple subject	ecommendat to route co	ions of the Committee are forwarded to Course for approval in nfirmation by the Traffic Division.					
1.			Uniformed Service Run (1km, 3km, 10km and Half Marathon) June 14, 2015 7:00 a.m. – 11:00 a.m. Please see attached route est.					
2.	Event: Date: Time: Roads In	npacted:	Motorcycle Ride for Dad June 20, 2015 10:00 a.m. – D :00 a.m. Rolling intersection closures. Please see attached route list.					
3.	Event: Date: Time: Location		National Aboriginal Day June 21, 2015 5145 a.m. – 7:00 a.m. Bannerman Park – Shanawdithit Memorial					

Sunrise ceremony celebrating National Aboriginal Day. Event includes prayers, ceremonies and some light hand drumming.

Special Events Advisory Recommendations:

It is the recommendation of the Committee that Council approve the above noted events subject to the conditions set out by the Special Events Advisory Committee. The Committee also requests Council approve a Noise By-Law exemption for the National Aboriginal Day.

Tanya Haywood Director, Recreation Division Department of Community Services

Details:

Enclosures



DEPARTMENT OF COMMUNITY SERVICES City of St. John's Po Box 908 St. John's NL Canada A1C 5M2 WWW.STJOHNS.CA

Fifth Annual Uniformed Services Run (USR IV) Course Details

10 K Road Race

Course Marshal Locations

- Park Rd at Squires Rd -
- Park Rd at Waterford Bridge Rd
- Cowan Ave at Waterford Bridge Rd
- Bay Bulls Rd at Waterford Bridge Rd
- Bay Bulls Rd at Southside Rd
- Road Deluxe at Waterford Bridge Rd
- Waterford Bridge Rd at Water Street at Topsail Rd
- Waterford Bridge Rd at Symes Bridge Rd
- Blackhead Rd at Southside Rd
- Southside Rd at Cousens Place
- Waterford Bridge Rd at Waterford Ave
- Waterford Bridge Rd at Chuckley Pear Place
- Waterford Bridge Rd at Nottingham Dr
- Waterford Bridge Rd at Sherwood Dr
- Waterford Bridge Rd at Waterford Lane
- Southside Rd at Waterford Lane

'Road Race in Progress' Sign Locations

- N5 Regular Minutes - On Waterford Bridge Rd, West of intersection with Park Rd
- On Bay Bulls Rd, West of intersection with Southside Rd
- On Water St, East of intersection with testile St
- On Cowan Ave, North of intersectio with Waterford Bridge Rd

Road Closures/Restrictions

- Closures/Restrictions Bay Bulls Rd at Water and Bridge Rd (when runners returning to Bowring park for finish) Leslie St at Water of when runners proceeding to Blackhead Rd & then on to Southside Rd

Notifications (mail drops)

> All residences and businesses along route -

Half Marathon Road Race

Course Marshal Locations

- Park Rd at Squires Rd
- Park Rd at Waterford Bridge Rd
- Cowan Ave at Waterford Bridge Rd
- Bay Bulls Rd at Waterford Bridge Rd
- Bay Bulls Rd at Southside Rd
- Road Deluxe at Waterford Bridge Rd
- Waterford Bridge Rd at Water Street at Topsail Rd
- Waterford Bridge Rd at Symes Bridge Rd
- Blackhead Rd at Southside Rd
- Southside Rd at Cousens Place
- Waterford Bridge Rd at Waterford Ave
- Waterford Bridge Rd at Chuckley Pear Place _
- Waterford Bridge Rd at Nottingham Dr
- Waterford Bridge Rd at Sherwood Dr
- Waterford Bridge Rd at Waterford Lane
- Southside Rd at Waterford Lane
- Perlin Rd at Waterford Bridge Rd
- Edison Place at Waterford Bridge Rd
- Edison Place Extension at Waterford River Walk
- Requiar Minutes Park Ave (Mount Pearl) at Waterford River Walk
- Forest Ave (Mount Pearl) at Waterford River Walk
- Winston Ave (Mount Pearl) at Waterford River Walk Turnaround point on Waterford River Walk, West of Winston Ave Park Road at Waterford River Walk
- Park Road at Waterford River Walk
- Southside Road at Waterford Rive Walk (near Noseworthy's store)

'Road Race in Progress' Sign Locations

- On Waterford Bridge Rd, West of intersection with Park Rd (same as 10 k)
- On Bay Bulls Rd, West of intersection with Southside Rd (same as 10 k)
- On Water St, East of intersection with Leslie St (same as 10 k)
- On Cowan Ave Worth of intersection with Waterford Bridge Rd (same as 10 k)

Road Closures/Restrictions

- Bay Bulls Rd at Waterford Bridge Rd (when runners proceed on to Waterford River Walk) -
- Leslie St at Water St when runners proceed to Blackhead Rd & then on to Southside Rd
- _ Coned running lane on Bay Bulls Road where the Waterford River Walk crosses the road

Notifications (mail drops)

All residences and businesses along route

Motorcyle Ride for Dad Route

Intersection blocking will be conducted by RNC Traffic Services, Canadian Motorcycle Cruisers and RNC Police Studies Program Cadets.

The parade route begins at the NL Power parking lot on Kenmount Road blocking the EASTBOUND CURB lane providing a safe exit for the parade.

A RNC Traffic Services unit will be the lead Police Vehicle. AT NO POINT WILL ANYONE PASS THIS LEAD POLICE VEHICLE UNLESS DIRECTED BY SAID POLICE VEHICLE.

The parade will leave the parking lot turning right onto Kenmount Road in the curb lane.

The parade will then continue east on Kenmount Road until it gets to the intersection of Thorburn Road and Freshwater Road. At this point the parade will switch from the curb lane to the left lane.

The parade will then continue east on Freshwater Road and then make a right turn onto Atam's Avenue by Booth Memorial High School and then stay left and continue down Prince of Wales Street

The parade then continues down over Barter's Hill, across Waldegrave Street and then turns right onto Water Street entering into the left lane immediately after the turn is made.

The parade then continues west on Water Street and continues onto Wood Bridge Road. It continues west on Waterford Bridge Road making a right turn onto Brookfield Road

The parade then makes a left turn onto Topsail Road entering Ne curb lane immediately after the turn is made.

The parade then makes its way west on Topsail Road in the curb lane until it reaches the on-ramp for Kenmount Road East. When the parade enters onto Kenmount **Road** it stays in the curb lane until the next direction change.

When the parade reaches the Brad Gushue on-range it makes a right turn. The parade continues north on the Brad Gushue Highway until the Goldstone Street **S**. At this exit the parade makes a left turn.

Once on Kelsey Drive the parade stays in the curb lane until Wal-Mart. At the Wal-Mart parking lot the parade will enter the second entrance and begin thing into the assigned parking area.

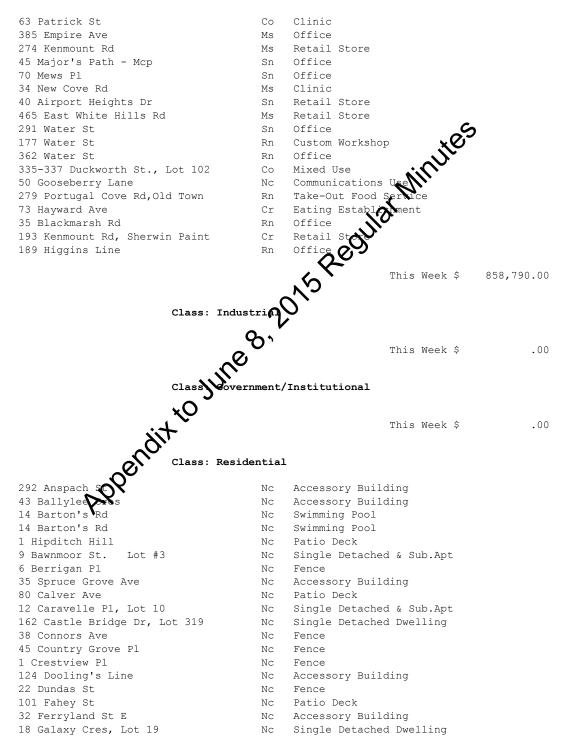
DEVELOPMENT PERMITS LIST DEPARTMENT OF PLANNING, DEVELOPMENT AND ENGINEERING FOR THE PERIOD OF May 28, 2015 TO June 3, 2015

Code	Applicant	Application	Location	Ward	Development Officer's Decision	Date
СОМ	WHW Architects	Gas Station & Convenience Store	54 Ropewalk Lane	3	Approved	15-06-01
RES		Home Office for Brite Plumbing and Electrical	19 Silverton Street	5	Approved	15-06-03
СОМ		Propane Tanks behind Booster Juice/Quizno's	320 Torbay Road	1	Approved	15-06-03
					1105	
				ا. ش	Gerard Doran	
* C R C A O	ode Classification: ES - Residential OM - Commercial G - Agriculture T - Other	INST - Institutional IND - Industrial	Als Re	Sular	Gerard Doran Development S Department of	Supervisor Planning
* C R C A O V	ode Classification: ES - Residential OM - Commercial G - Agriculture T - Other his list is issued for inform writing of the Development to the St. John's Local Boa	INST - Institutional IND - Industrial nation purposes only. Applicants t Officer's decision and of their ri ard of Appeal.	s have be made sed in ight to appel any decision	Sular	Gerard Doran Development Department of	Supervisor Planning
* C R C A O V	ode Classification: ES - Residential OM - Commercial G - Agriculture T - Other his list is issued for inform writing of the Development to the St. John's Local Boa	INST - Institutional IND - Industrial ND - Industrial Applicants officer's decision and of their ri Ind of Appeal.	s have be madwised in ight to appel any decision	Jular	Gerard Doran Development Department of	Supervisor Planning
* C R C A O V	ode Classification: ES - Residential OM - Commercial G - Agriculture T - Other his list is issued for inform writing of the Development to the St. John's Local Boa	INST - Institutional IND - Industrial ND - Industrial tofficer's decision and of their ri rd of Appeal.	s have be madwised in ight to appel any decision	Jular	Gerard Doran Development Department of	Supervisor Planning

Building Permits List Council's June 8, 2015 Regular Meeting

Permits Issued: 2015/05/28 To 2015/06/03

Class: Commercial



14 Gibbs Pl Nc Patio Deck 8 Gibbon Pl Nc Accessory Building 34 Henry St Nc Fence Nc Accessory Building 16 Huntingdale Dr Fence 16 Huntingdale Dr Nc 49 Kenai Cres Nc Fence Nc Accessory Building 166 Ladysmith Dr Nc Fence 166 Ladysmith Dr Nc Single Detached Dwelling 181 Ladysmith Dr, Lot 616 Nc Single Detached & Sub.Apt 183 Ladysmith Dr , Lot 615 189 Ladysmith Dr, Lot 612 Nc Single Detached & Sub.Apt 52 Larner St Nc Fence 8 Lewisporte Pl Nc Accessory Building Nc Swimming Pool 116 Logy Bay Rd 76 Mcniven Pl Nc Accessory Building Nc Fence Nc Patio Deck 109 New Pennywell Rd 23 Parade St Nc Patio Deck 129 Pleasant St Accessory Building Nc Accessory Building Nc Accessory Building Nc Fence Nc Accessory Building Nc Fence Nc Accessory Building Nc Single Deconed & Sub.Apt Nc Single Deconed & Sub.Apt Nc Single Detached Dwelling Nc Single Detached & Sub.Apt Nc Accessory Building Co Anne Office Co Iome Occupation Ex Ferr 67 Prescott St Nc Fence 1 Purcell St 19 Rotary Dr 13 St. Shotts Pl 39 Sgt. Craig Gillam Ave 12 Stanford Pl 206 Stavanger Dr 284 Stavanger Dr 26 Sugar Pine Cres. Lot #364 19 Sugar Pine Cres, Lot 263 7 Tigress St, Lot 633 600 Topsail Rd 22 Balnafad Pl Conforme C Ex Fence 307 Airport Heights Dr 13 Tamarack St Single Detached & Sub.Apt 80 Calver Ave ...s Rd Queen's Rd 148 Torbay Rd 99-101 Terra Nova Rd 6 Victoria St 80 Calver Ave 2 Cuckhold's Control 148 Torbay 148 Control Single Detached Dwelling Rn Single Detached Dwelling Townhousing Rn Single Detached Dwelling Rn Townhousing Rn Townhousing Rn Rn Apartment Building Rn Apartment Building 2 Cuckhold's Cove Rd 204 Forest P Rn Townhousing Sw Single Detached & Sub.Apt Sw Single Detached Dwelling 204 Forest Ro 14 Gibbs Pl Sw Single Detached Dwelling Sw Single Detached & Sub.Apt 60 Paddy Dobbin Dr Sw Single Detached Dwelling This Week \$ 3,745,618.00 Class: Demolition This Week \$.00 This Week''s Total: \$ 4,604,408.00

Repair Permits Issued: 2015/05/28 To 2015/06/03 \$ 245,200.00

Legend

Со	Change Of Occupancy
Cr	Chng Of Occ/Renovtns
Εx	Extension
Nc	New Construction

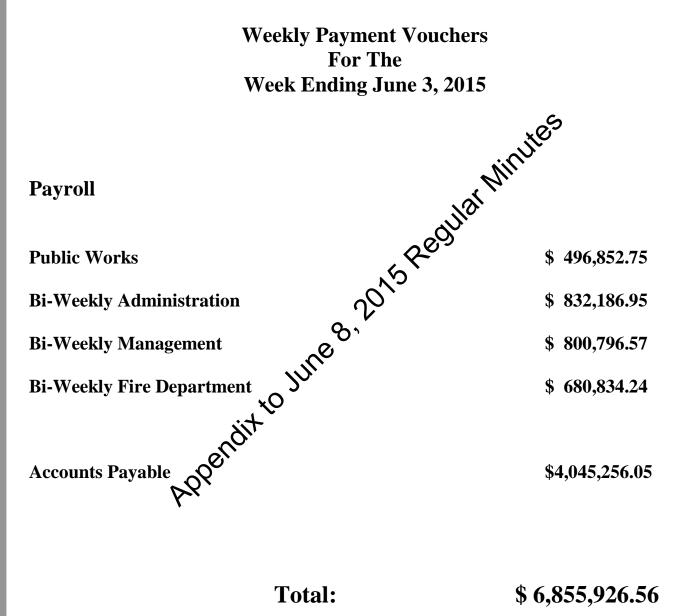
Oc Occupant Change

- Rn Renovations Sw Site Work Ms Mobile Sign Sn Sign

- Dm Demolition

YEAR TO DATE COMPARISONS										
June 8, 2015										
<u> </u>										
TYPE	2014	2015	% VARIANCE (+/-)							
Commercial	\$44,078,000.00	\$76,867,000.00								
Industrial	\$125,300.00	\$0.00	N -100							
Government/Institutional	\$42,509,000.00	\$8,006,000.00	-81							
Residential	\$46,411,000.00	\$32,040,000	-31							
Repairs	\$1,485,000.00	\$1,760.00	19							
		6×-								
Housing Units (1 & 2 Family Dwellings)	111	0 ^{1,3} 77	-31							
TOTAL	\$134,608,300.	\$118,675,000.00	-12							
Respectfully Submitted,	\$134,608,300.00									
Jason Sinyard, P. Eng., MBA Director of Planning & Devel	Lopment									

Memorandum



Total:

\$ 6,855,926.56



DEPARTMENT OF FINANCE CITY OF ST. JOHN'S PO BOX 908 ST. JOHN'S NL CANADA A1C 5M2 WWW.STJOHNS.CA